



REGIONAL SPECIALISED METEOROLOGICAL CENTRE-TROPICAL CYCLONES, NEW DELHI

SPECIAL TROPICAL WEATHER OUTLOOK

DEMS-RSMC TROPICAL CYCLONES NEW DELHI DATED 02.12.2023

SPECIAL TROPICAL WEATHER OUTLOOK FOR NORTH INDIAN OCEAN (THE BAY OF BENGAL AND THE ARABIAN SEA) VALID FOR NEXT 168 HOURS ISSUED AT 1500 UTC OF 02.12.2023 BASED ON 1200 UTC OF 02.12.2023.

SUB: DEEP DEPRESSION OVER SOUTHWEST BAY OF BENGAL (CYCLONE ALERT FOR ANDHRA PRADESH AND ADJOINING NORTH TAMIL NADU-PUDUCHERRY COASTS: YELLOW MESSAGE)

THE DEEP DEPRESSION OVER SOUTHWEST BAY OF BENGAL MOVED WEST-NORTHWESTWARDS WITH A SPEED OF 7 KMPH DURING PAST 06 HOURS AND LAY CENTERED AT 1200 UTC OF TODAY, THE 2ND DECEMBER, 2023 OVER THE SAME REGION NEAR LATITUDE 10.9°N AND LONGITUDE 83.1°E, ABOUT 380 KM EAST-SOUTHEAST OF PUDUCHERRY (43331), 390 KM SOUTHEAST OF CHENNAI (43279), 520 KM SOUTHEAST OF NELLORE (43245), 620 KM SOUTH-SOUTHEAST OF BAPATLA (43220) AND 620 KM SOUTH-SOUTHEAST OF MACHILIPATNAM (43185).

IT IS LIKELY TO MOVE WEST-NORTHWESTWARDS AND INTENSIFY INTO A CYCLONIC STORM OVER SOUTHWEST BAY OF BENGAL DURING NEXT 12 HOURS. THEREAFTER, IT WOULD MOVE NORTHWESTWARDS AND REACH WESTCENTRAL BAY OF BENGAL OFF SOUTH ANDHRA PRADESH AND ADJOINING NORTH TAMILNADU COASTS BY 0600 UTC OF $4^{\rm TH}$ DECEMBER.

THEREAFTER, IT WOULD MOVE NEARLY NORTHWARDS ALMOST PARALLEL AND CLOSE TO SOUTH ANDHRA PRADESH COAST AND CROSS SOUTH ANDHRA PRADESH COAST BETWEEN NELLORE AND MACHILIPATNAM AROUND 0600 UTC OF 5TH DECEMBER AS A **CYCLONIC STORM** WITH A MAXIMUM SUSTAINED WIND SPEED OF 80-90 KMPH GUSTING TO 100 KMPH.

Date/Time (UTC)	Position (Lat. ^⁰ N/ long. ^⁰ E)	Maximum sustained surface wind speed (Kmph)	Category of cyclonic disturbance	
02.12.23/1200	10.9/83.1	55-65 kmph gusting to 75 kmph	Deep Depression	
02.12.23/1800	11.3/82.7	55-65 kmph gusting to 75 kmph	Deep Depression	
03.12.23/0000	11.7/82.3	60-70 kmph gusting to 80 kmph	Cyclonic Storm	
03.12.23/0600	12.2/81.9	65-75 kmph gusting to 85 kmph	Cyclonic Storm	
03.12.23/1200	12.7/81.4	70-80 kmph gusting to 90 kmph	Cyclonic Storm	
04.12.23/0000	13.5/81.0	75-85 kmph gusting to 95 kmph	Cyclonic Storm	
04.12.23/1200	14.5/80.6	80-90 kmph gusting to 100 kmph	Cyclonic Storm	
05.12.23/0000	15.5/80.8	80-90 kmph gusting to 100 kmph	Cyclonic Storm	
05.12.23/1200	16.5/81.2	60-70 kmph gusting to 80 kmph	Cyclonic Storm	
06.12.23/0000	17.6/82.3	45-55 kmph gusting to 65 kmph	Depression	
06.12.23/1200	18.5/83.5	25-35 kmph gusting to 45 kmph	Well Marked Low Pressure Area	

Track and Intensity Forecasts:

INSAT-3D IMAGERY AT 1200 UTC, INDICATE FURTHER ORGANISATION OF CLOUD MASS. ASSOCIATED INTENSITY IS T2.0. ASSOCIATED SCATTERED TO BROKEN LOW/MEDIUM CLOUDS WITH EMBEDED INTENSE TO VERY INTENSE CONVECTION LAY OVER SOUTH AND ADJOINING CENTRAL BAY OF BENGAL BETWEEN LATITUDE 6.0°N TO 17.0°N LONGITUDE 80.0E TO 90.0E. MINIMUM CLOUD TOP TEMPERATURE IS MINUS 93 DEGREE CELSIUS.

ASSOCIATED MAXIMUM SUSTAINED WIND SPEED IS 30 KNOTS GUSTING TO 40 KNOTS. ESTIMATED CENTRAL PRESSURE IS 1000 HPA. SEA CONDITION IS LIKELY TO BE VERY ROUGH OVER THE SOUTHWEST & ADJOINING SOUTHEAST BAY OF BENGAL.

MADDEN JULIAN OSCILLATION (MJO) IS CURRENTLY IN PHASE 3 WITH AMPLITUDE GREATER THAN 1. IT WOULD MOVE ACROSS PHASES 3 AND 4 WITH AMPLITUDE GREATER THAN 1 DURING 2ND TO 6TH DECEMBER. THUS, MJO WOULD SUPPORT CYCLOGENESIS OVER THE BAY OF BENGAL (BOB) REGION TILL 6TH DECEMBER. SEA SURFACE TEMPERATURE ALONG 27⁰C. TROPICAL CYCLONE HEAT POTENTIAL IS 60-70 KJ/CM² OVER SOUTHWEST AND WESTCENTRAL BOB. THE NCICS BASED FORECASTS FOR EQUATORIAL WAVES INDICATE STRENGTHENING OF WESTERLY WINDS ALONGWITH PRESENCE OF EQUATORIAL ROSSBY WAVES & MJO OVER SOUTH BOB AND EASTERLY WINDS OVER CENTRAL BOB TILL 4TH DECEMBER. THE CONVECTIVE CLOUD CLUSTERS ARE COMING CLOSER. ALL THESE LARGE SCALE FEATURES ARE FAVOURABLE FOR FURTHER INTENSIFICATION OF SYSTEM INTO A CYCLONIC STORM.

CURRENT ENVIRONMENTAL FEATURES INDICATE, INCREASE IN POSITIVE LOW LEVEL VORTICITY TO 150X10⁻⁶S⁻¹ AROUND SYSTEM CENTRE WITH VERTICAL EXTENSION UPTO 200 HPA LEVEL. THE VORTICITY FIELD SHOWS NO TILTING WITH HEIGHT. POSITIVE LOW LEVEL CONVERGENCE IS ALOMOST SAME DURING PAST 6 HOURS AND IS ABOUT 20 X 10⁻⁵ S⁻¹ TO THE EAST OF SYSTEM CENTRE. POSITIVE UPPER LEVEL DIVERGENCE IS SAME AND IS ABOUT 30 X 10⁻⁵ S⁻¹ TO THE NORTHEAST OF THE SYSTEM CENTRE WITH LESS DIVERGENCE EQUATORWARD. THUS, EQUATORWARD OUTFLOW IS DECREASED AND POLEWARD OUTFLOW IS INCREASED. THERE IS NOT MUCH CHANGE IN WIND SHEAR AND IS ABOUT 10-20 KNOTS OVER SOUTHWEST BOB. TOTAL PRECIPITABLE WATER IMAGERY IS INDICATING WARM MOIST AIR ADVECTION FROM SOUTH AND SOUTHEAST SECTOR.


UPPER TROPOSPHERIC RIDGE RUNS ALONG 14⁰N. FROM 4TH DECEMBER/0000 UTC, THE SYSTEM WILL COME CLOSER TO THE RIDGE AND HENCE WOULD MOVE NEARLY NORTHWARDS AND BY 5TH /0000 UTC, IT WOULD CROSS RIDGE AND HENCE RECURVE NORTHEASTWARDS FROM 5TH DECEMBER/0000 UTC. UPPER TROPOSPHERIC WINDS ARE OF THE ORDER OF 50-60 KNOTS OVER NORTH ANDHRA PRADESH AND ODISHA COASTS. IT WOULD LEAD TO HIGHER WIND SHEAR.

MOST OF THE MODELS ARE INDICATING INTIAL WEST-NORTHWESTWARDS MOVEMENT FOLLOWED BY NORTHWESTWARDS MOVEMENT TOWARDS ANDHRA PRADESH COAST. THE LANDFALL POINT IS VARYING BETWEEN LATITUDE 15.5-16.5⁰N/80.0-82.0⁰E. HOWEVER, NCUM MODEL IS INDICATING LANDFALL NEAR 13.3N/80.1E. IMD MME IS INDICATING LANDFALL NEAR 16.3N/81.2E. THE LANDFALL TIME IS VARYING BETWEEN 4TH/1800 UTC TO 5TH/1500 UTC.

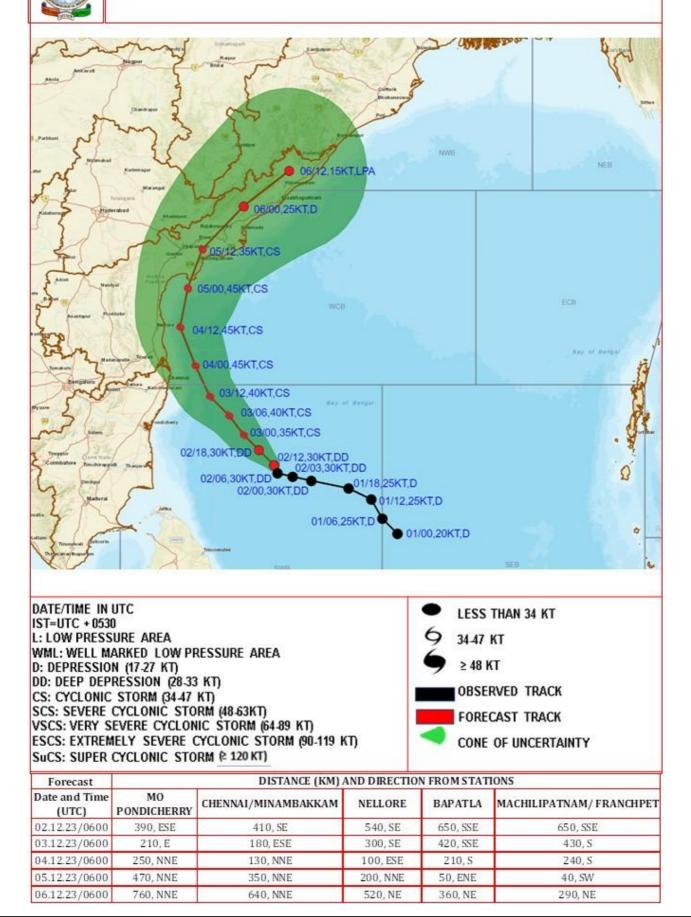
CONSIDERING ALL THE ABOVE, THE DEEP DEPRESSION IS LIKELY TO MOVE WEST-NORTHWESTWARDS AND INTENSIFY INTO A CYCLONIC STORM OVER SOUTHWEST BAY OF BENGAL DURING NEXT 12 HOURS. THEREAFTER, IT WOULD MOVE NORTHWESTWARDS AND REACH WESTCENTRAL BAY OF BENGAL OFF SOUTH ANDHRA PRADESH AND ADJOINING NORTH TAMILNADU COASTS BY 0600 UTC OF 4^{TH} DECEMBER.

THEREAFTER, IT WOULD MOVE NEARLY NORTHWARDS ALMOST PARALLEL AND CLOSE TO SOUTH ANDHRA PRADESH COAST AND CROSS SOUTH ANDHRA PRADESH COAST BETWEEN NELLORE AND MACHILIPATNAM AROUND 0600 UTC OF 5TH DECEMBER AS A CYCLONIC STORM WITH A MAXIMUM SUSTAINED WIND SPEED OF 80-90 KMPH GUSTING TO 100 KMPH.

> (D R PATTANAIK) RSMC NEW DELHI

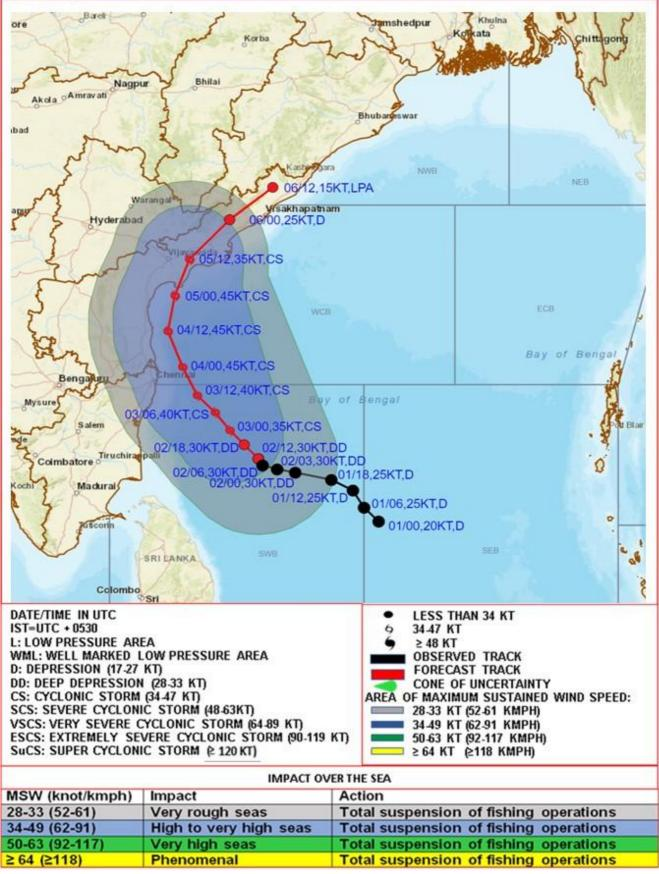


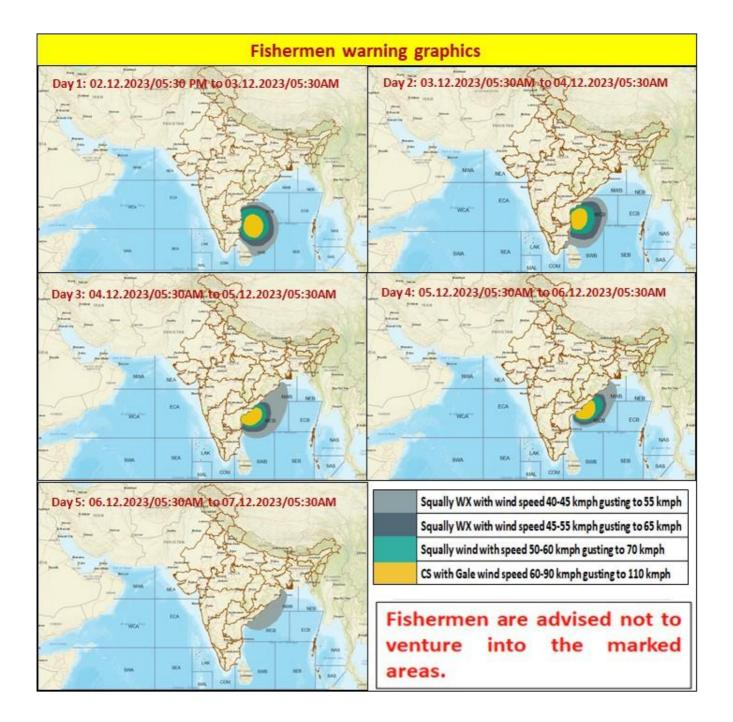
OBSERVED AND FORECAST TRACK ALONGWITH CONE OF UNCERTAINITY IN ASSOCIATION WITH DEEP DEPRESSION OVER SOUTHWEST BAY OF BENGAL BASED ON 1200 UTC (1730 IST) OF 02 ND DECEMBER 2023.



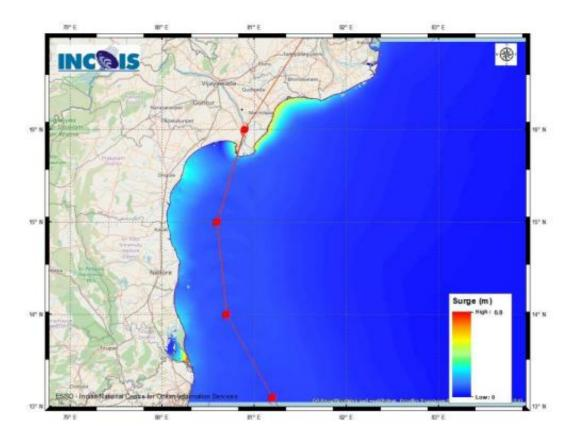


OBSERVED & FORECAST TRACK, MAXIMUM SUSTAINED WIND AND QUADRANT WIND IN ASSOCIATION WITH DD OVER SOUTHWEST BAY OF BENGAL BASED ON 1200 UTC (1730 IST) OF 02ND DECEMBER 2023.





Storm Surge Warning Graphics based on Forecast Track



STORM SURGE HEIGHT INFORMATION:

* The below listed surge heights are over and above astronomical tide.

MANDAL/TALUK	DISTRICT	STATE/UNION TERRITORY	NEARESTPLACE OF HABITATION		EXPECTED INUNDATIO N EXTENT (km)
Machilipatnam	Krishna	Andhra Pradesh	Chinagollapalem	· 0.4-0.8	Upto 0.49
Sullurpeta	Nellore	Andhra Pradesh	Rayareddipalem	0.2-0.6	Upto 0.44
Avanigadda	Krishna	Andhra Pradesh	Ramakrishnapuram	0.3-0.5	Upto 0.10
Narsapur	West Godavari	Andhra Pradesh	Perupalem	0.4-0.5	Upto 0.15
Repalle	Guntur	Andhra Pradesh	Repalle	0.2-0.5	Upto 0.34